

CAPE COD

MASHPEE ROTARY CORRIDOR STUDY

Public Listening Session

Mashpee Public Library

April 11, 2019

AGENDA

Welcome + Introductions
Project Overview
Existing Conditions
Visioning Exercise
Next Steps

OTARY

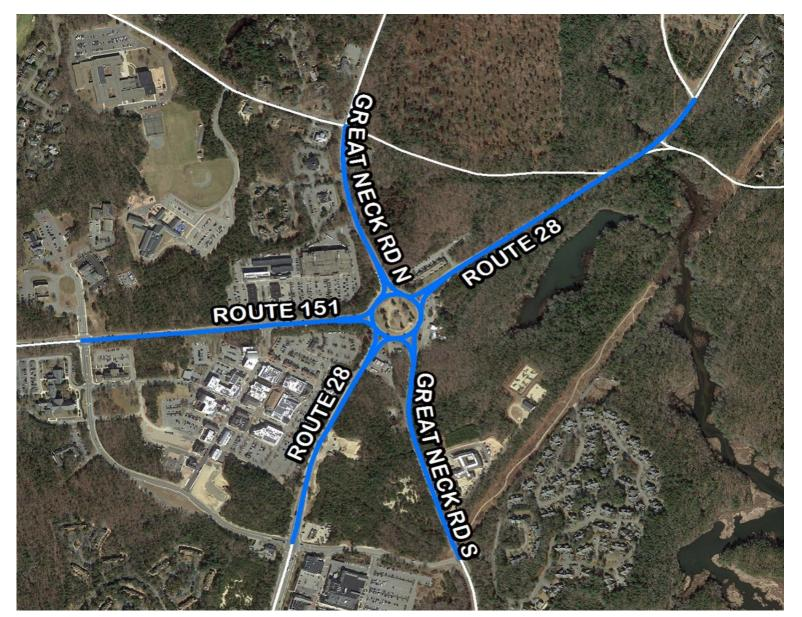
MASHPEE ROTARY CORRIDOR STUDY PROJECT SUMMARY



BACKGROUND

This study is funded by the Massachusetts Department of Transportation through the Federal Fiscal Year 2019 Unified Planning Work Program as approved by the Cape Cod Metropolitan Organization

STUDY AREA



PROJECT GOALS

Improve Safety

Reduce Congestion

Accommodate All Users

PROJECT OVERVIEW

Develop alternatives that will provide **safe** and convenient access within the study area for all users of the roadway system including pedestrians, bicyclists, transit users, and motorists.





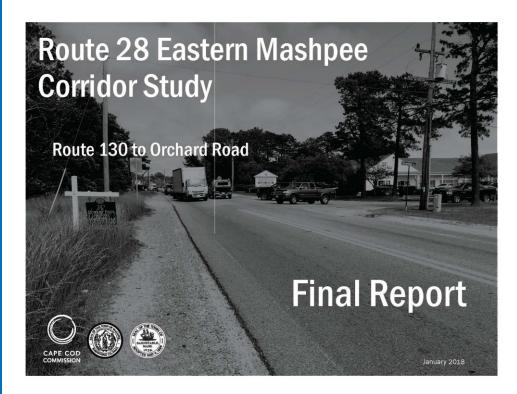


PROJECT SCHEDULE

Task	Product	MAY- JAN '19	FEB	MAR	APR	MAY	JUN	JUL	AUG	SEP	OCT
Task 1: Project Initiation	SOW & PPP										
Task 2: Data Collection, Mapping, and Site Visit	Data and Maps for Other Tasks										
Task 3: Listening Session	Summary of Listening Session				\diamond						
Task 4: Concept Development and Refinement	Concepts for Public Meeting										
Task 5: Public Review of Concepts	Summary of Public Meeting								\diamond		
Task 6: Draft and Final Report	Draft and Final Report										
- Coordination Meeting(s)											

OTHER PROJECTS

- Route 28 Eastern Mashpee Study (CCC)
- Route 151 Corridor Improvements (Town/MassDOT)
- Route 28 at Donna's Lane Signal Improvements (MassDOT)
- Regional Transportation Plan (RTP) Outreach
- Land Use and Zoning Discussions



ROUTE 28 EASTERN MASHPEE Route 130 to Orchard Road

Completed January 2018 by Cape Cod Commission

Recommendations included:

- Sidewalk or multi-use path on Route 28
- Left-turn pockets
- Bus stop upgrades
- Consideration of Bowdoin Road roundabout/traffic signal



ROUTE 151 CORRIDOR IMPROVEMENTS

Roadway Safety Audit (April 2018)

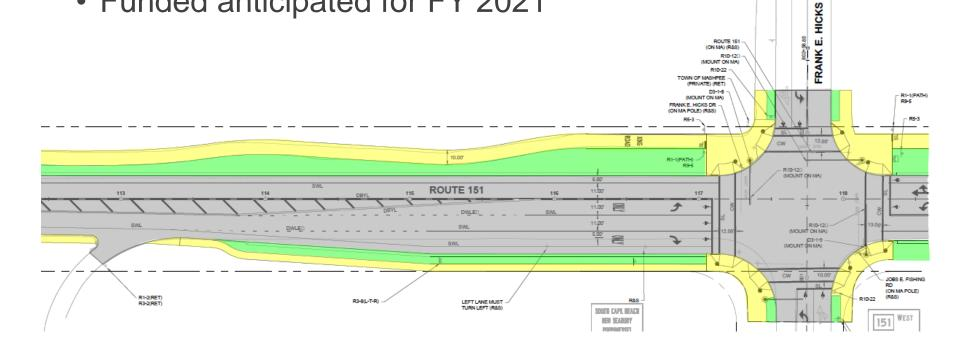
- Route 151 at Job's Fishing Road/Frank E Hicks Drive



ROUTE 151 CORRIDOR IMPROVEMENTS

MassDOT/Town of Mashpee design project

- From Falmouth town line to Market Street
- 25% Design Public Hearing on March 21, 2019
- Funded anticipated for FY 2021



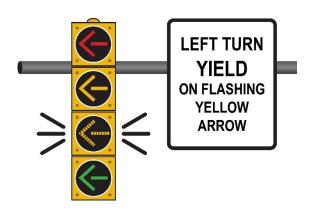
R

ROUTE 151 (ON MA) (R8S)

Route 28 at Jobs Fishing Rd Signal Improvements

MassDOT project

- Flashing Yellow Arrow Upgrades
- Pedestrian Signal Head Countdown Heads
- Curb Ramp upgrades





2020 REGIONAL TRANSPORTATION PLAN

Outreach meetings Feb 2019

- Eastham, Mashpee and Hyannis
- 25-Year Regional Vision
 - Goals
 - Objectives
 - Performance Measures
 - Policies and Strategies

Additional Outreach Meetings

- May/June 2019

http://www.capecodcommission.org/RTP



2018 CAPE COD REGIONAL POLICY PLAN

Vision for the Future

RURAL

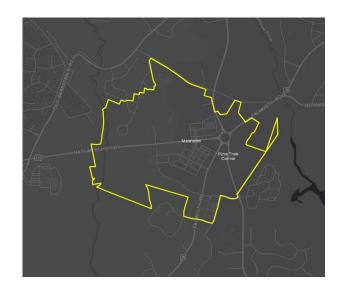
DEVELOPMENT

NATURAL AREAS

- Protect the region's natural resources to provide vital ecosystems services
- Focus economic revitalization in existing centers of activity
- Identification of Community Activity Centers

SUBURBAN

DEVELOPMENT



INDUSTRIAL ACTIVITY

MILITARY AND

TRANSPORTATION



MARITIME AREAS

HISTORIC AREAS

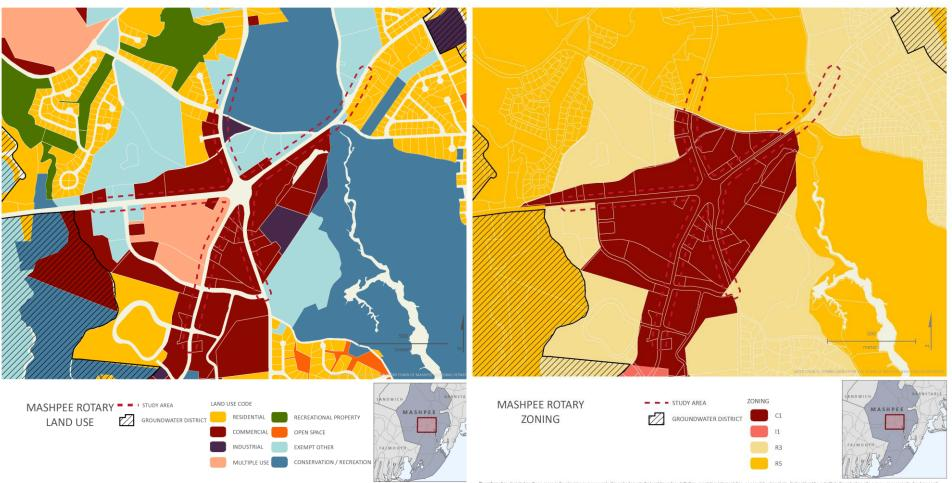
COMMUNITY

LAND USE PLANNING \leftrightarrow TRANSPORTATION PLANNING



REGIONAL POLICY PLAN ↔ REGIONAL TRANSPORTATION PLAN

LAND USE AND ZONING



The information depicted on these maps is for planning purposes only. It is not adequate for legal boundary definition, regulatory interpretation, or parcel level analysis. It should not be substitute for actual on-site survey, or supersede deed resear....




EXISTING CONDITIONS

- Site Visit
- Data Collection
 - Traffic Counts
 - Multi-Modal Accommodations
 - Crash Reports



Route 28 at Meetinghouse Road



Route 28 at Quinaquisset Avenue

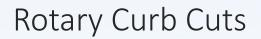


Great Neck Road North at Old Barnstable Road



Mashpee Rotary towards Falmouth








Entering the Rotary from Great Neck Road South



Route 151 Approaching Rotary



Route 151 at Market Street




Route 28 at Mashpee Commons Driveway (North)



Route 28 at Mashpee Commons Driveway (South)



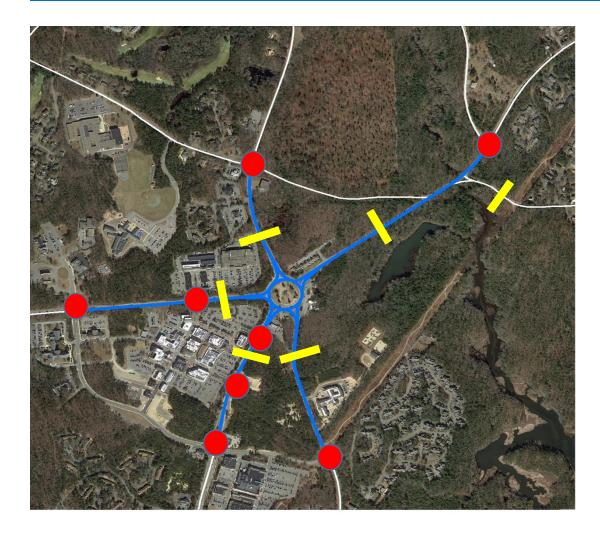
Route 28 at Shellback Way/Charles Street



Great Neck Road South at Donna's Lane/Windchime Way



DATA COLLECTION

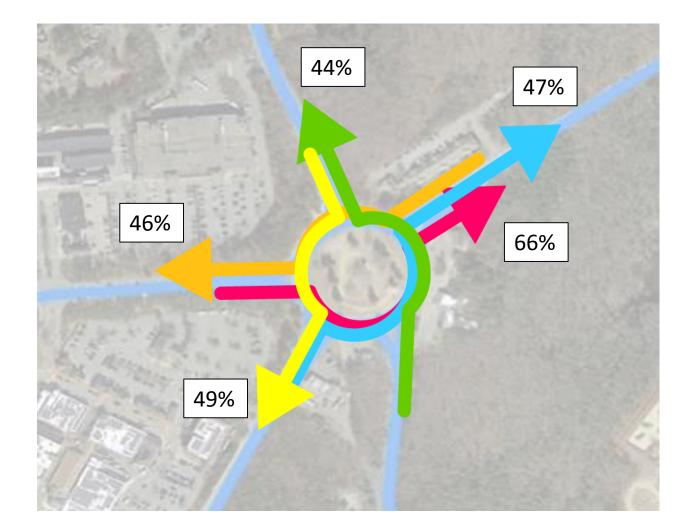


Traffic Counts – Summer 2018

 Average Daily Traffic counts (ADT)

Intersection Counts (4-6PM)

ROTARY MOVEMENTS

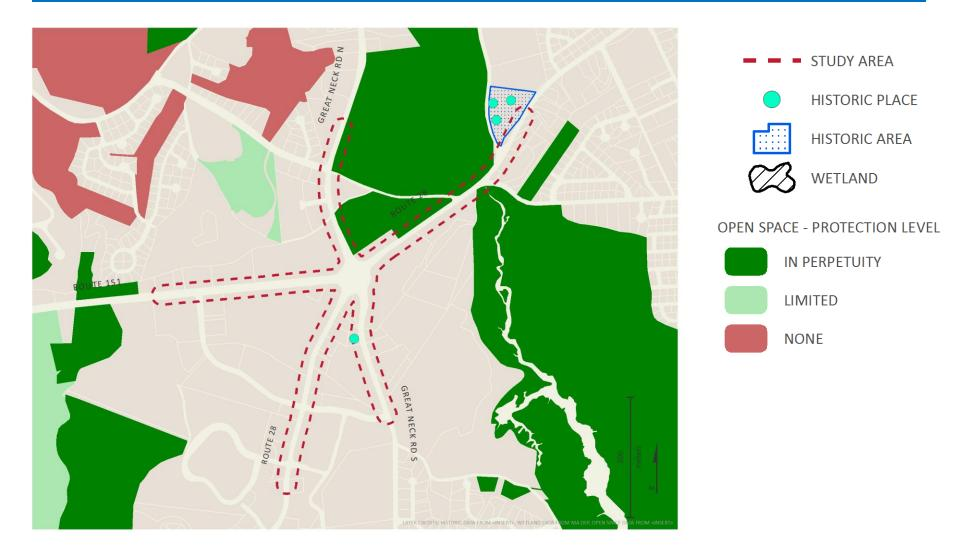


Origin-Destination Study (PM Peak Hour)

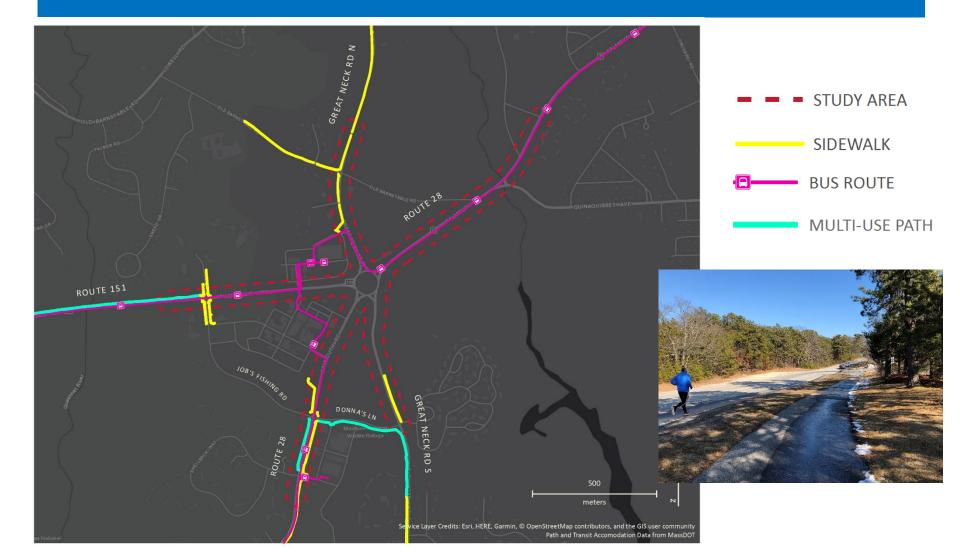
SPEED LIMITS




OPEN SPACE, WETLANDS, AND HISTORIC PROPERTIES




EXISTING CONDITIONS: MULTI-MODAL ACCOMODATIONS



EXISTING CONDITIONS: BIKE/PED ACCOMODATIONS



EXISTING CONDITIONS: BIKE/PED ACCOMODATIONS



EXISTING CONDITIONS: TRANSIT

- Cape Cod Regional Transit Authority
 - Sealine (Falmouth Hyannis)
 - Bourne Run (Wareham Mashpee)
- Others

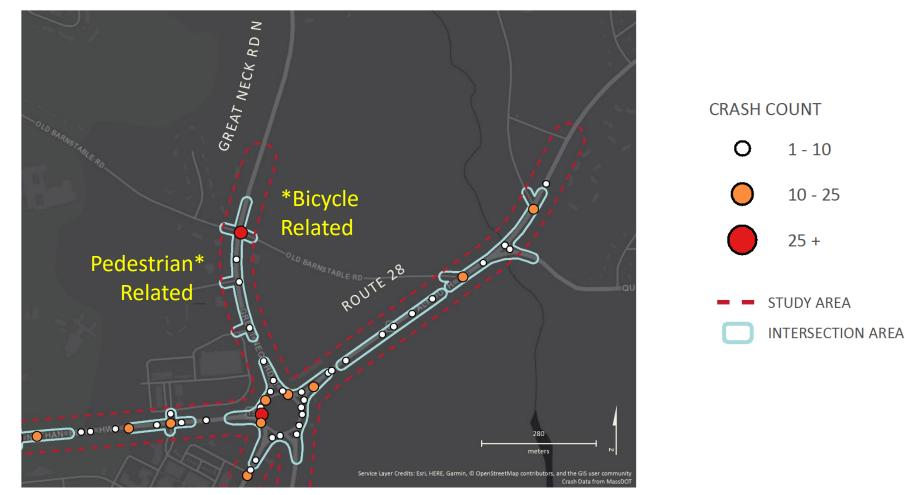






EXISTING CONDITIONS: SAFETY

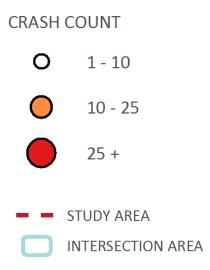
MassDOT Crash Data (2012-2016)



EXISTING CONDITIONS: SAFETY

MassDOT Crash Data (2012-2016)





Mashpee Rotary Crashes



Rear End Sideswipe Single Vehicle Other

Manner of Collision

*A Top 50 Crash Location on Cape Cod

VISIONING EXERCISE

- What are the things you LIKE in this area?
- What are the **ISSUES** you see?
- What would you like to see CHANGED?
- Focus on the ROADWAY, SIDEWALKS, AND PATHS
- All thoughts are welcomed

Please sign up on the sign in sheet to be involved with followup meetings and be included in the project email list.



NEXT STEPS

- Review and Summarize Input from Today's Meeting
- Concept Development and Analysis
 Summer 2019
- Public Meeting: Review of Draft Concepts
 Late Summer/Early Fall 2019
- Draft and Final Report Fall 2019

THANK YOU

or more information

www.capecodcommission.org/MashpeeRotary

Steven Tupper Transportation Program Manager stupper@capecodcommission.org 508.362.3828 Colleen Medeiros Transportation Engineer colleen.medeiros@capecodcommission.org 508.362.3828